## **Protium**



## Seize The Deal!



GS013EEL1638246

**Customer Name** 

Prema Traders (1st Property)

**State-City** 

Tamil Nadu-Tiruvallur

**Asset Description** 

Property No. 1

All That Piece And Parcel Of Land And Building Comprised In Gramanatham Old S. No. 256, As Per Patta New S. No. 256/21, Measuring With An Extent Of 689 Sq.ft. Situated At Vengal Kuppam Village, Thiruvallur Taluk, Thruvallur District Bounded By North: House Belongs To Mr. Elumalai In S. No. 256/20, South: Eswaran Koil Street, East: House Belong To Mr. Syed Kadhar In S. No. 256/22, West: Common Passage In S.

No. 256/19

**Type of Property** 

Residential-Independent House

Area

689 Sq. Ft.

**Possession Status** 

Symbolic

**Property Status** 

Occupied

**Sale Price** 

INR 4,90,000/-

## Site Image Applicant Name: M/s. PREMA TRADERS Lead Id: A047892 Selfie Approach Road Kitchen Pic (In Case of Resi Collateral) Elevation

## **Protium**

**LAN Number** 

GS013EEL1638246

**Customer Name** 

Prema Traders (2nd Property)

**State-City** 

Tamil Nadu-Tiruvallur

**Asset Description** 

Property No. 2

All That Piece And Parcel Of Property Bearing Plot No. 33 Comprised In S. No. 1162/1 &1164, , As Per Patta New S. No. 1162/100 & 1164/84 Measuring With An Extent Of 1800 Sq.ft. Situated At "Rasi Estate" ,Layout Approved Vide Dtcp No. 921/1989, Vadamadurai Village, Uthukottai Taluk, Thiruvallur, Bound By: North: Plot No. 32, South: 30 Feet Vide Road, East: Plot No. 34, West: 30 Feet Vide Road

**Type of Property** 

Residential-Independent House

Area

1800 Sq. Ft.

**Possession Status** 

Symbolic

**Property Status** 

Occupied

Sale Price

INR 17,60,000/-











GS040EEL1229823

**Customer Name** 

**Royal Interior Works** 

**State-City** 

Tamil Nadu-Madurai

**Asset Description** 

P. No. 508, S. No. 221/21b An Extent Of 891 Sq.ft. The House Site Along With Rcc House Building Vahayaraha, Bearing Door No. 3/52, Asst No. 1838 Situated At Kovilpappakudi Village, Madurai, North Taluk And Madurai District – 625 018 And Bounded With The Sub Registration District Of Madurai Joint No. 4 And Registration District Of Madurai South North By: House Of Mr. Jeyaraman, South By: Common Street And House Of Mr. Mani, East By: House Of Mr. Samanatham Konar, West By: House Of Mr. Raman & Mrs. Pitchaiyammal

**Type of Property** 

Residential-Independent House

Area

891 Sq. Ft.

**Possession Status** 

Physical

**Property Status** 

Vacant

**Sale Price** 

INR 17,00,000/-











LAN Number	GS090EEL1497391					
Customer Name	Vijaya Document Writer					
State-City	Tamil Nadu-Tirupathi					
Asset Description	Survey No. 359, Old D. No. 4-1-176 B, Present D No. 4-1-176/C, Revenue Ward No. 4, Sowrastra Nagar & Patnoolu Veedi, Tirupati Town, Tirupathi Urban Mandalam, Tirupathi Sub-District, Chittoor District, Andhra Pradesh					
Type of Property	Residential-Independent House					
Area	318 Sq. Ft.					
Possession Status	Symbolic					
Property Status	Occupied					
Sale Price	INR 25,00,000/-					





GS029EEL1717427

**Customer Name** 

Sri Raghavendra Industries

**State-City** 

Tamil Nadu-Chennai

**Asset Description** 

All The Piece And Parcel Of The Land And Building As Measuring 1076sq. Ft Comprised In Gramanatham Old Survey No. 152/2, Sub Division Of Gramanatham New Survey No. 152/52 As Per Gramanatham Patta No. 842, Situated At No. 87 Veppampattu Village, Tiruvallur Taluk And District Within The Registration District Of Tiruvallur And Sub Registration District Of Tiruvallur Joint 1 Bounded As Under: North: 16 Feet Road, South: Raghava House Plot, East: Vacant Plot, West: Ramamoorthy Plot

Measurement:

East To West On The Northern Side – 29.9 Feet East To West On The Southern Side – 29.9 Feet North To South On The Eastern Side – 36 Feet North To South On The Western Side – 36 Feet Totally 1076 Sq.ft

**Type of Property** 

Residential-Independent House

Area

1076 Sq. Ft.

**Possession Status** 

Symbolic

**Property Status** 

Occupied

**Sale Price** 

INR 27,00,000/-











GS009EEL1127818

**Customer Name** 

Sri Sellandi Amman Auto Consulting

**State-City** 

Tamil Nadu-Coimbatore

**Asset Description** 

Tirupur Registration District Joint I Sub Registration District Tirupur Taluk, Iduvai Village, S.f. No. 168/1 In Acre 0.75, S.f. No. 161/2 In Acre 7.95, S.f. No. 161/2a In Acre 3.09, S.f. No. 160 In Acre 8.27, S.f. No. 160/1 In Acre 3.48 The Land Was Developed In The Name Of "Malar Gardens" In Site No. 30 Within Following Boundaries And Measurements:

East: Site No. 35, West: 25 Ft Width South North Road, South: Site No. 29 S North: Site No. 31

In This Middle

East – West On The Both The Sides-63 Ft, South – North On The Both Sides-31 Ft

Admeasuring 1953 Sq Ft (181.439 Sq. Mtr) Extent Of Land With Using The Rights To Layout Roads Common Usage And Common Pathways Etc

**Type of Property** 

Residential-Independent House

Area

1953 Sq. Ft.

**Possession Status** 

Symbolic

**Property Status** 

Occupied

Sale Price

INR 34,20,000/-











LAN Number GS029EEL189759

**Customer Name** Divyadharshini Enterprises

State-City Tamil Nadu-Tiruvallur

Asset Description
Gramanatham Survey No. 282/2a2, Tsfr Extract No. 19, No. 11, Dr. Ambedkar Street, Mittnamalli Village, Avadi Taluk, Tiruvallur District

Type of Property Residential-Independent House

**Area** 2891 Sq. Ft.

Possession Status Physical

Property Status Vacant

**Sale Price** INR 24,90,000/-







GS088EEL1853885

**Customer Name** 

Y K Garments (1st Property)

**State-City** 

Tamil Nadu-Vellore

**Asset Description** 

(As Per The Document No. 2506/2018 Sale Deed)

All The Piece And Parcel Of The Immovable Property Landsite Bearing S.f. No. 130/1b1 In New Sub Division No. 130/1b1a – 0.06.50 Ares Is Acre 0.16 Cent In Situated At Village Ayan Punjai, Pakkiripalayam Village, Chengam Taluk, Chengam, Srd Thiruvannamalai, Rd Thiruvannamalai

District Within The Boundaries:

East Of: Property Of Harikrishnan West Of: Property Hold By Raman

North Of: Sf No. 130/4, Property Of Kannapillai

South Of: Thar Road

In This Admeasuring Acre 0.16 Cent Extent Of Land For This Pathway Rights Through The Mamul Pathway Rights Etc. The Said Property Situated Within The Limit Of Pakkiripalayam Village Panchayat,

Chengam Panchayat Union.

**Type of Property** 

Residential-Independent House

Area

736 Sq. Ft.

**Possession Status** 

Symbolic

**Property Status** 

Occupied

**Sale Price** 

INR 13,10,000/-











1	Λ١	N	N	٠.	m	h	er
	ΔΙ	N	N	u	m	n	er

GS088EEL1853885

**Customer Name** 

Y K Garments(2nd Property)

**State-City** 

Tamil Nadu-Vellore

**Asset Description** 

(As Per Document No. 6717/2021 Settlement Deed)

All The Piece And Parcel Of The Immovable Property Residential Site Bearing F No. 132/2 Part As Per Sub Division S F No. 358/18b Is Situated At In This Village Natham Pakkiripalayam Village, Chengam Srd, Thiruvannamalai District Within The Following Boundaries:

North, West Of: House Of Chinnathambi

East Of: Street

South Of: Property Of Muniyappan, Moorthi

In This Admeasuring North- South On The North 6.6 Mt. Is 21.64 Feet On The South 6.2 Mtr Is 20.33 Feet, East -West On The West 11.0 Mt., Is 36.08 Feet, On The East 10.4 Mt. Is 34.11 Feet I.e. Totally Measuring 736 Sq. Ft, Is 68.35 Sq. Mt Entire Extent Of Vacant Land."

**Type of Property** 

Land-Land

Area

6976 Sq. Ft.

**Possession Status** 

Symbolic

**Property Status** 

Occupied

Sale Price

INR 33,10,000/-











GS028EEL1913137

**Customer Name** 

Maran Multi Cuisine Restaurant

State-City

Tamil Nadu-Vellore

**Asset Description** 

All that piece and parcel of the land andbuilding situated at New Door no. 12, Old Door No. 18/2, Municipality ta Assessment No. 025/017/00666, Totally admeasuring 1555 ½ Sq. Ft, situated at Appaiy Street, Ward – A, block No. 19, Arcot Town, Arcot TK, Ranipet Dt. Measuring 1555 ½ Sq. Ft of Land comprised in old survey no. 146/1, and as per TSLR old Town Survey No. 43 part and new Town Survey No. 43/5 within the Sub Registration District of Arot Registration District of Ranipet within the boundaries hereunder:

East: House of Dhasarathan

West: Lane of Genesa Chettiyar and Property of Arjunam and Rajendiran

North: Property of Ganesa Ćhettiyar

Residential-Independent House

South: Appaiy Street and Property of Arjunam and Rajendiran

Measuring for Item – 1: on the northern side  $3\frac{1}{2}$  ft, On he southern side  $3\frac{1}{2}$  Ft, On the Eastern side 37 ft, On the Western side 37 ft, admeasuring  $129\frac{1}{2}$  sq. ft. of land and building

Measuring for Item – 2: on the northern side 8 ft, On he southern side 8 Ft, On the Eastern side 32 ft, On the Western side 32 ft, admeasuring 256 sq. ft. of land and building.

Measuring for Item - 3: on the northern side 36 ft, On the southern side 36 Ft, On the Eastern side 33 ft, On the Western side 32 ft, admeasuring 1170 sq. ft. of land and building.

Totally admeasuring 129  $\frac{1}{2}$  + 256 + 1170 = 1555  $\frac{1}{2}$  Sq. Ft. of land & building

**Type of Property** 

4555 S S

Area

1555.5 Sq. Ft.

**Possession Status** 

Symbolic

**Property Status** 

Occupied

Sale Price

INR 30,81,000/-







GS089EEL1230049

**Customer Name** 

Shihas Bakery

**State-City** 

Tamilnadu-Coimbatore

**Asset Description** 

In Coimbatore Registration Officer, Coimbatore Joint 1, Sub Registration District, Coimbatore Taluk, Anuparpalayam Village, S.f. No. 150, Nanja Acres 2.50, Kist Rs. 23.59. In This An Extent Of Nanja Acres 0.40, Kist Rs. 3.72 In S.f. No. 150/1, In This, Vacant Site Is Having The Boundaries And

Measurements As Follow:

**Boundaries:** 

South By: S.f. No. 149

West By: Other Land Property

North By: 20 Feet Wide East – West Road

East By: Other Landed Property

In The Middle, The Property Measurements: East To West On The North: 44 ½ Feet

East To West On The South: 41 Feet

North To South On The East:  $28 \frac{1}{2} + 27 = 55 \frac{1}{2}$  Ft

North To South On The West: 60 1/2 Ft

**Type of Property** 

Residential-Independent House

Area

1261 Sq. Ft.

**Possession Status** 

Symbolic

**Property Status** 

Occupied

Sale Price

INR 31,10,000/-









GS028EEL1431352

**Customer Name** 

**Sree Sai Plastics** 

State-City

Tamil Nadu-Katpadi

**Asset Description** 

All The Piece And Parcel Of Land And Building In Plot No. 60, Situated At Katpadi Village, Katpadi Tk, Vellor District, Measuring 1800 Sq. Ft Of The Land Comprised In Old Survey No. 714/11 And As Per Patta Old Survey No. 714/11a1a And New Survey No. 714/131 Within The Sub Registration District Of Katpadi And The Registration District Of Vellore Within The Boundaries Hereunder: East By Plot No. 61, West By: Plot No. 59, North By: 23 Ft Road, South By: Auxilium Women's College Compound. Measuring On The Norther Side 30 Ft On The Southern Side 30 Ft, On The Eastern Side 60 Ft, On The Western Side 60 Ft. Admeasuring 1800 Sq. Ft Of The Land And Building

**Type of Property** 

Residential-Resi + Commercial

Area

1800 Sq. Ft.

**Possession Status** 

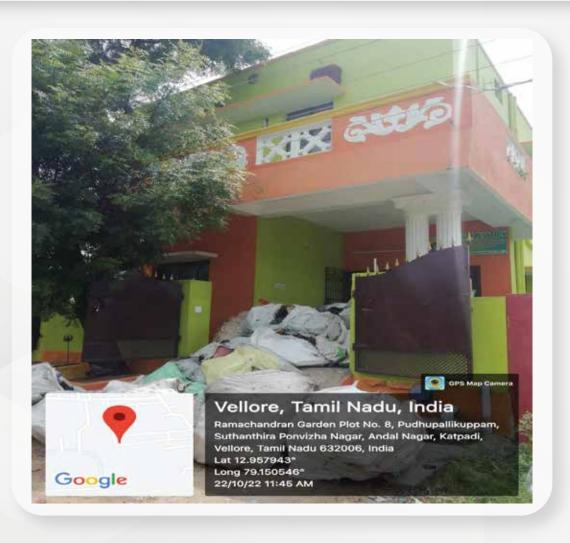
Symbolic

**Property Status** 

Vacant

Sale Price

INR 56,30,000/-





GS028EEL0954503

**Customer Name** 

M G Dairy Farm

State-City

Tamil Nadu-Gudiyattam

**Asset Description** 

Item 1

All The Piece And Parcel Of Land And Building Bearing Assessment No. 1077situated At S. Krishnapuram Village, Sengundram Madura, Gudiyattam Tk, Vellore Dt. Measuring 2786 Sq. Ft Of Land Comprised In Old Survey No. 61 And Per Subdivision District Of Vellore Within The Boundaries Hereunder:

East By: Property Of Chennaiya And Venkatachalam West By: Property Of Balaji Mandir In Survey No. 61/87 North By: Property Of Loganathan And Sulochana

South By: Street

Measuring On The Northern Side: 35 ¾ Ft, On The South Side: 43 Ft, On The Eastern Side: 77 Ft, On The Western Side 64 ½ Ft, Admeasuring 2786 Sq. Ft Of The Land And Building Together With All Other Rights, Buildings, Improvements And Easements Appurtenant Thereto.

Item 2

All The Piece And Parcel Of Land And Building Situated At Sengundaram Village, Gudiyattam Tk, Vellore Dt. Measuring 23 Cent Of Land Comprised In Old Survey No. 62/2 And New Survey No. 62/2a, Old Patta No. 859 Within The Sub Registration District Of Gudiyattam Registration District Of Vellore Within The Boundaries Hereunder:

East By: Passage

West By: Land Of Gunasundari North By: Land Of Loganathan South By: Land Of Dhanapal

Measuring Land Of 23 Cents Land And Building Together With All Other Rights, Buildings, Improvements And Easements Appurtenant Thereto"

**Type of Property** 

Residential-Independent House

Area

2786 Sq. Ft.

**Possession Status** 

Symbolic

**Property Status** 

Vacant

Sale Price

INR 43,00,000/-















GS088EEL2020440

**Customer Name** 

MKI Enterprises

State-City

Tamil Nadu-Salem

**Asset Description** 

All The Piece And Parcel Of The Immovable Property Residential Site Bearing Sro Old Natham S No. 176, New Natham S No. 512/31 In This 2006 1/4 + 600 = 2606 1/4 Sq Ft, Land Situated In Pachampalayam Padaveedu Village, Salem West Read. District, Sangagiri Sro Within The Following **Boundaries** 

North: Mariyamman Kovil House, 4 1/4 Ft Wide Common Lane

South: Kannan House And Manson Selvam House

East: Muthugounder Property West: 2nd Item 600 Sq.ft Property

Measurement – East West North Side – 54 ½ Feet, East West South Side - 54 ½ Feet, South North East Side - 40 Feet, South North West 35 Feet, Measuring Of 2006 1/4 Square Feet Of Land, Totally Measuring Of (2006) 1/4 Square Feet) Of Land All The Mamool Pathway And Easement Are Rights

North: Mariyamman Kovil House, 4 1/4 Ft Wide Road Common Lane

South: Kannan House And Manson Salvan Selvam House

East: 1st Item 2006 1/4 Sq. Ft. Property West: South North Panchayat Pathway Measurement – East West North Side – 15 Feet, East West South Side – 15 Feet, South North East Side - 40 Feet, South North West 35 Feet, Measuring Of 600 Square Feet Of Land, Totally Measuring Of (600 Square Feet) Of Land All The Mamool Pathway And Easement Are Rights Together With All Other Rights, Buildings, Improvement And Easements

**Appurtenant Thereto**"

**Type of Property** 

Residential-Independent House

Area

2620 Sq. Ft.

**Possession Status** 

Physical

**Property Status** 

Vacant

Sale Price

INR 44.83.000/-











GS029EEL1497769

**Customer Name** 

A D T Rice Shop

**State-City** 

Tamil Nadu-Tiruvallur

**Asset Description** 

"Immovable Property Residential House Consist Of G+1 Floor, Bearing Door No. 635, Admeasuring 421 Sq.mtr Equally To 4600 Sq. Ft. Of The House Site Along With Buitup Area 3082 Sq.ft. Comprised In Gramanatham Old Survey No. 43, Sub – Division Of New Survey No. 43/11, As Per The Gramnathampatta No. 766, Situated At No. 11, Manellur Village, Gummidipoondi Taluk, Thiruvallur District Bounded As Under Bounded As East: Streat Ins Survey No. 43/13, South: Plot In Survey No. 43/12, West: Play Group Of Government High Secondary School In Survey No. 43/10, North: Plot In Survey No. 43/9"

**Type of Property** 

Residential-Independent House

Area

4500 Sq. Ft.

**Possession Status** 

Symbolic

**Property Status** 

Vacant

Sale Price

INR 81,00,000/-





GS040EEL467741

**Customer Name** 

Ponvel Bio Energy & Ponvel Traders

**State-City** 

Tamil Nadu-Ettaiyapuram

**Asset Description** 

All The Piece And Parcel Of Being S. No. 667/1, Melakaranthai Village, Melakaranthai Village Panchayat, Pudhur Panchayat Union, Palaiyankottai, Regd. Dist. Ettayapuram Sro Measuring With An Extent Of 1.09 Acre

Boundaries For 1.09 Acre Of Land North Of - S. No. 700 Punja Land South Of - S. No. 667/2 Punja Land

East Of – Road

West Of - S. No. 699 Punja Land

**Type of Property** 

Commercial-Industrial

Area

47476.04 Sq. Ft.

**Possession Status** 


Symbolic

**Property Status** 

Occupied

Sale Price

INR 34,70,000/-





GS029EEL1783120

**Customer Name** 

Sri Thirupthi Catering Services

**State-City** 

Tamil Nadu-Chennai

**Asset Description** 

All That Piece And Parcel Of Land And Building 1674 Sq. Ft. Out Of 4360 Sq. Ft. In Plot No. 24 Comprised In Survey No. 154/1, Situated At Door No. 10/15, Arisikar Street, Menambedu, Ambattur And Chennai District Within The Registration District Of Chennai North Sub Registration District Of Ambattur Bounded As

North By: Property Belong To Mr. Elumalai And Kanniammal South By: Property Belong To Mr. Govindasamy Achari

East By: Property Belong To Mr. Mahendran And Gandhi House

West By: Property Belongs To Mr. D. Gopi & Mr. Umapathy And 7 Feet

Wide Common Pathway

**Admeasuring** 

East To West On The Northen Side: 20 Feet 0 Inches East To West On The Southern Side: 27 Feet 9 Inches North To South On The Eastern Side: 69 Feet 6 Inches

North To South On The Western Side: 29.8 + 12 + 31 Feet 10.6 Inches

Total Measuring 1674 Sq. Ft.

Situated Within The Sub Registrar District Of Ambattur And Registration

District Of North Chennai

Together With All Other Rights, Buildings, Improvements, And Easements

Appurtenant Thereto

Type of Property

Residential-Independent House

Area

1674 Sq. Ft.

**Possession Status** 

Symbolic

**Property Status** 

Occupied

Sale Price

INR 70,00,000/-











GS046LAP1936595

**Customer Name** 

Sri Murugan Auto Spares

State-City

Tamil Nadu-Namakkal

**Asset Description** 

All The Piece And Parcel Of Residential Building In Namakkal District, Namakkal Rd, Tiruchengode Sro, Tiruchengode Village, S. No. 252/5 In This For The Extent Of 987 ½ Square Feet Of Land And Other Easement Rights Within The Following Boundaries And Measurements:

North – 25 Feet Wide Road East – L. 123house Property South – L. 124 House Property West – 25 Feet Wide Road Bit –1:

East West North Side 35 Feet, East Wast South 35 Feet North South East Side 25 Feet, North South West 25 Feet Measuring Of 875 Square Feet Bit -2:

East West North Side 5 Feet, East Wast South Side 5 Feet North South East Side 20 Feet, North South West Side 20 Feet Measuring Of 100 Square Feet Bit-3:

East West North Side 5 Feet, East Wast South 0 Feet North South East Side 7 Feet, North South West 5 Feet Measuring Of 12 ½ Square Feet

Total Measuring Of 987 ½ Square Feet Of Land With All The Mamool Pathway And Easement Are Rights In Situated At Tiruchengode Village Within The Limit Of Tiruchengode Municipality.

Together With All Other Rights, Buildings, Improvements, And Easements Appurtenant Thereto

**Type of Property** 

Residential-Independent House

Area

987 Sq. Ft.

**Possession Status** 

Symbolic


**Property Status** 

Occupied

Sale Price

INR 79.16.000/-







GS088EEL2102345

**Customer Name** 

Arul Distributors

State-City

Tamil Nadu-Namakkal

**Asset Description** 

All The Piece And Parcel Of The Immovable Property Residential Site Bearing As Per Patta No. 59 In This At Present As Per New Patta No. 283, Survey No. 77/3d, P. Hec. 0.32.5 Is Kist Rs. 1.25 For This P. Ac. 0.80 – 1/4 Cent Thottipalayam Village, Tiruchengode Taluk, Tiruchengode S.r.d., Namakkal, R.d., Namakkal District, Within The Following Boundaries:

Road In S.f. No. 77/3a, East To: West To: Animur Village Limit S.f. Nos. 77/3a, 77/5d, North To:

S.f. No. 76, Animur Village Limit, South To:

Admeasuring P.a. 0.80 1/4 Cent Of Agri Land And The Above Said Land Had A Common Mamool Pathway And Easementary Rights Thereto. The Said Land Situates Within The Limit Of Thottipalayam Village

Panchayat

**Type of Property** 

Residential-Independent House

Area

34989 Sq. Ft.

**Possession Status** 

Symbolic

**Property Status** 

Occupied

Sale Price

INR 1,50,32,000/-







GS046LAP1857979

**Customer Name** 

Megala Tvs Agency

State-City

Tamil Nadu-Krishnagiri

**Asset Description** 

All The Piece And Parcel Land With Commercial Building Situated In Krishnagiri District, Krishanagiri Registration District, Uthangarai Sro, Uthangarai Taluk, Uthangarai Village, Patta No. 76 Bearing S No. 27/1b Hector 0.04 5 Kist 0.12 As Per Sub Division S. No. 27/1b1 In This For An Extent 3440 Square Feet Of Land And All Other Easement Rights

Within The Following Boundaries And Measurements:-North Of – Kunhayee Ammal Property East Of- Shanthi Theatre Empty Land South Of – Uthangarai To Thiruvannamalai Main Road West Of – Shanmugam Property

East West North Side 40 Feet, East West South Side 40 Feet North South East Side 86 Feet, North South West Side 86 Feet

Totally Measuring 3440 Square Feet Of Land With All The Mamool Pathway And Easement Are Rights Is Situated At Uthangarai Village Within The Limits Of Uthangarai Town Panchayath

**Type of Property** 

Commercial-Shop

Area

3440 Sq. Ft.

**Possession Status** 

Symbolic

**Property Status** 

Occupied

Sale Price

INR 1,51,10,000/-





For more information, please write to auction@protium.co.in or contact:

Rajesh Mukesh Singh

Legal Operations

<u>\$ 865 202 5581</u>

rajesh.singh4@protium.co.in

Saravanan S

National Collections Head

**\** 889 205 3588

⊠ saravanan.s@protium.co.in

**Sheetal Divakar Karambar** 

Legal Head

**996 771 7759** 

Sheetal.karambar@protium.co.in